

PROVINCIAL DEPARTMENT OF EDUCATION - NORTHERN PROVINCE

SECOND TERM EXAMINATION-2018



INDEX NO	Grade 10	Time: 3 hours

	Part I	
Sele	ct the most suitable answer and write them on the bla	nks for the
que	stions from 1-10.	
01)	Total 50% mass of the atmosphere is in the km from the	surface of the
	earth.	
	(10 - 16, 5 - 6, 16 - 26)	
02)	Lowest temperature of the atmosphere is in the sp	ohere. (Tropo
	Strato , Meso)	
03)	The element is in the continental crust (Magnesium, Aluminium, Su	lphur).
04)	The sea is connected with the ocean is (CaspianSea, Dead sea, Chine	ese sea).
05)	The first one define the distribution of the climatic distribution	of the world
	(Miller, Aristotle, Keppan).	
06)	The importance place of river valley of is in Italy	for the paddy
	cultivation. (Nile, Bo, Mississippi).	
07)	95% of the total production of the natural rubber in the world i	s produced in
	the countries. (South and South East Asia, West Europe,	East Asia).
08)	The organic compost manure production Centre of Sri Lanka is in	l
	(Kurunagala, Matale, Anuradhapura).	
09)	The important Iron and steel manufacturing Centre of Japan is	(Kobe, South
	Wales, Shangshewan).	
10)	The area of the topographic map sheet of Sri Lanka is (1000 squa	re centimeter
	1000 square kilometer, 10000 square kilometer).	
Stat	e whether the following statements are right or wrong and put	circle around
the 1	relevant letter.	
11)	The Lake Titicaca is situated on the highest elevation of the world.	(R/W)
12)	1% of the total surface of the earth is in the crust of the earth.	(R/W)
13)	The flat surface on the highest elevation is plateau.	(R/W)
14)	The paddy is the staple food of the majority people of the world.	(R/W)
15)	Rhine River is formed from the lake	(\mathbf{R}/\mathbf{W})

Select the	number of	the group of	f the answ	ver after joi	n the column A	with column B
and write	the numbe	r on the blan	ık.			
16)	A			В		
1. Troposp	here	A.	has r	no water, vap	our, clouds, dust	
2. Stratosp	here	В.	has	less gases.		
3. Mesosph	nere	C.	has 1	apse rate of	the temperature.	
		D.	Mete	eorite destroy	ys and burn.	
(1) CDA	(2) (CAD	(3) E	BAC	(4) DAB	()
17)	A			В		
1. Uppe	r Mantle		A.	Silican, n	nagnesium.	
2. Conti	nental crust	-	B.	Nickel, Ir	on.	
3. Outer	core		C.	Silica, Al	uminum.	
			D.	Olivine, S	Silicate.	
(1)ACB	(2) I	OCB	(3) (CBA	(4) CAB	()
18) A				В		
1. Nor	th America		A.	Manchuri	ian plain.	
2. Sou	th America		B.	Nullabar	plain.	
3. Asia	a		C.	Brazilian	plateau.	
			D.	Appalach	ian mountain.	
(1) CDB	(2) A	ACD	(3) (CAB	(4) DCA	()
19)	A		В			
1.	Amur		A. C	aspian Sea.		
2.	Volga		B. Pa	acific Ocean		
3.	Danube		C. B	ay of Bengal	l.	
			D. B	lack Sea.		
(1)BAD	(2)	DAB	(3) (CBA	(4) DCB	()
20)	A		В			
	talam	A.	_	awatha.		
	ıradhapura	В.		wakala.		
3. Kalı	utara	C. D.		uwila. a illuppalam	a.	
(1) CDB	}	(2) ADB	_:_ -:	(3) BDC	(4) CDA()

21) The Ozone layer			
21) The Ozone layer	which is needed for t	the sustenance for the	e Biosphere is in the
22) The m	nap is included the phys	sical and cultural featu	res.
23) The region of a			
	-		
24) The 66 ½ ° northern	n latitude is		
25) Largest landscape of	on the earth are oceans	and	
26) New wheat type is	introduced for the high	nest yield is	
27) The slope landsca	ape is slanting from	n the edge of the	continental shelf is
28) Flat land and che	ernoszem type of so	il is situated for the	.
cultivation.			
29) Rivers, Delta, Lake	es are the ideal place fo	or the	fishing.
30) The African co	ountry is famous	for cotton and t	extiles industry is
Select the number of	the most suitable ansv	wer and put them in t	he brackets.
31) The percentage of p	oure water in the world	is	
(1) 2.5 %	(2) 97.5%	(3) 20%	(4) 700/ (
` ,	, ,	(3) 2070	(4) 79% ()
32) The continent has the	ne Baikal Lake		
32) The continent has the (1) Europe	ne Baikal Lake (2) Australia	(3) Asia	(4) /9% () (4) Africa ()
32) The continent has th(1) Europe33) The export village of	ne Baikal Lake (2) Australia of Cashew is in	(3) Asia	(4) Africa ()
32) The continent has the	ne Baikal Lake (2) Australia		(4) Africa () (4) Kurunagala
32) The continent has the (1) Europe 33) The export village of (1) Rajangana	ne Baikal Lake (2) Australia of Cashew is in (2) Kadugambola	(3) Asia (3) Dambadeniya	(4) Africa ()
32) The continent has the (1) Europe 33) The export village of (1) Rajangana 34) The district has the	ne Baikal Lake (2) Australia of Cashew is in (2) Kadugambola Ambewela dairy farm.	(3) Asia (3) Dambadeniya	(4) Africa () (4) Kurunagala ()
32) The continent has the (1) Europe 33) The export village of (1) Rajangana	ne Baikal Lake (2) Australia of Cashew is in (2) Kadugambola	(3) Asia (3) Dambadeniya	(4) Africa () (4) Kurunagala () (4) Badulla
32) The continent has the (1) Europe 33) The export village of (1) Rajangana 34) The district has the (1) Pollannaruwa	ne Baikal Lake (2) Australia of Cashew is in (2) Kadugambola Ambewela dairy farm. (2) Nuwara Eliya	(3) Asia(3) Dambadeniya(3) Anurathapura	(4) Africa () (4) Kurunagala ()
32) The continent has the (1) Europe 33) The export village of (1) Rajangana 34) The district has the (1) Pollannaruwa	ne Baikal Lake (2) Australia of Cashew is in (2) Kadugambola Ambewela dairy farm. (2) Nuwara Eliya	(3) Asia(3) Dambadeniya(3) Anurathapura	(4) Africa () (4) Kurunagala () (4) Badulla
32) The continent has the (1) Europe 33) The export village of (1) Rajangana 34) The district has the (1) Pollannaruwa 35) The country is focus (1) India	ne Baikal Lake (2) Australia of Cashew is in (2) Kadugambola Ambewela dairy farm. (2) Nuwara Eliya sed on the usage of the (2) Pakistan	(3) Asia(3) Dambadeniya(3) Anurathapuracompost manure.(3) Sri Lanka	(4) Africa () (4) Kurunagala () (4) Badulla () (4) China()
32) The continent has the (1) Europe 33) The export village of (1) Rajangana 34) The district has the (1) Pollannaruwa 35) The country is focus	ne Baikal Lake (2) Australia of Cashew is in (2) Kadugambola Ambewela dairy farm. (2) Nuwara Eliya sed on the usage of the (2) Pakistan e following informatio	(3) Asia(3) Dambadeniya(3) Anurathapuracompost manure.(3) Sri Lanka	(4) Africa () (4) Kurunagala () (4) Badulla () (4) China()
32) The continent has the (1) Europe 33) The export village of (1) Rajangana 34) The district has the (1) Pollannaruwa 35) The country is focus (1) India Which the help of the	ne Baikal Lake (2) Australia of Cashew is in (2) Kadugambola Ambewela dairy farm. (2) Nuwara Eliya sed on the usage of the (2) Pakistan e following informatio fossil fuel.	(3) Asia(3) Dambadeniya(3) Anurathapuracompost manure.(3) Sri Lanka	(4) Africa () (4) Kurunagala () (4) Badulla () (4) China()
32) The continent has the (1) Europe 33) The export village of (1) Rajangana 34) The district has the (1) Pollannaruwa 35) The country is focus (1) India Which the help of the A -Combustion of the	ne Baikal Lake (2) Australia of Cashew is in (2) Kadugambola Ambewela dairy farm. (2) Nuwara Eliya sed on the usage of the (2) Pakistan e following informatio fossil fuel.	(3) Asia(3) Dambadeniya(3) Anurathapuracompost manure.(3) Sri Lanka	(4) Africa () (4) Kurunagala () (4) Badulla () (4) China()

- 36) Decrease in the factor is caused the increase in another factor are indicated by the statements.
 - (1) AC
- (2) BC
- (3) AD
- (4) AC (-----)
- 37) The statements are shown the increase in a factor is caused the increase in another factor.
 - (1) AD
- (2) BC
- (3) AC
- (4) AB (-----)
- 38) The colour of the vertical and horizontal lines of the grid of Sri Lanka metric map of 1:50 000.
 - (1) Black
- (2) Red
- (3) Yellow
- (4) Blue(-----)
- 39) The north is indicated with a vertical line and a full arrow is
 - (1) True north
- (2) Magnetic north
- (3) Grid north
- (4) Geographical north

(-----)

- 40) Exclusive economic zone of Sri Lanka.
 - (1) 12 nautical mile
- (2) 24 nautical mile
- (3) 200 nautical mile
- (4) 50 nautical mile

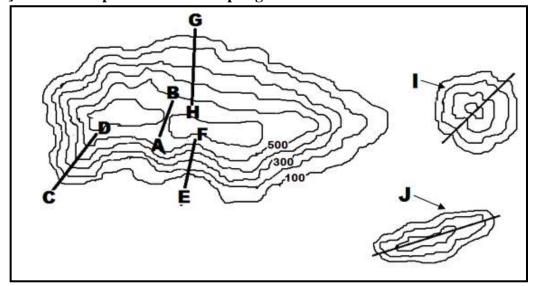
(-----)

 $(40 \times 1 = 40 \text{ Marks})$

Part II

Answer the FIVE (05) questions including the first one.

01) [A] With the help of the metric map is given below.

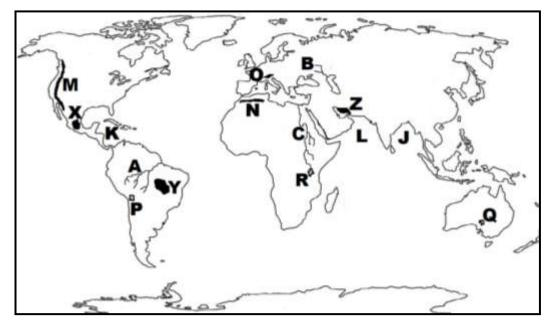


- I. The physical feature is indicated by A B.
- II. The physical feature is shown by the letters C-D (Gentle slope , Spur , Valley)
- III. The physical feature is shown by the letters $\,E-F\,$ (Spur , Valley , Concave plain)
- IV. The feature is shown by the letters G-H (Steep slope, Convex slope, Gentle slope)
- V. The feature is shown by the letter I (Long hill, Conical hill, Ranges of rocks)

 $(5\times2=10 \text{ Marks})$

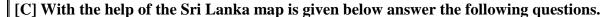
(Spur, Valley, Pass).

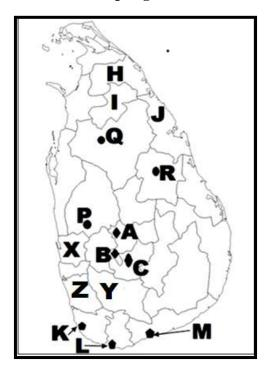
[B] With the help of the world map is given below answer the following questions



- I. The letter is indicated the Volga river from the letters of A,B, C.
- II. The letter is indicated the Alps mountain From the letters M,N, O.
- III. The letter is indicated the Caribean sea from the letters of J,K, L.
- IV. The letter is indicated the Ayre lake from the letters of P,Q, R.
- V. The letter is indicated the Iranian plateau from the letters of X,Y, Z.

 $(5\times1=5 \text{ Marks})$





- I. The letter is shown the Talawakala tea research station from the letters of A,B,C.
- II. The letter is indicated the Hingurangoda paddy research station from the letters of P, Q,R.
- III. The letter is shown the Weligama fishing harbour from the letters of K, L, M.
- IV. The letter is shown the mullaitivu District where rubber cultivation will be introduced from the letters of H, I, J.
- V. The letter is shown the Ratnapura District where Cinnamon is cultivated from the letters of H, I, J.

 $(5\times1=5 \text{ Marks})$

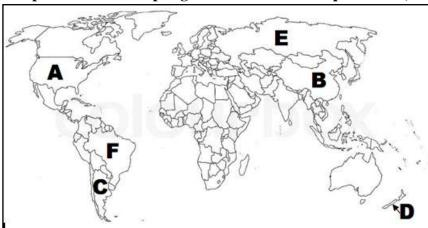
- **02)** I) What is lithosphere?
 - II) Write three benefits of atmosphere to the human.
 - III) Write three human factors are caused the water pollution and briefly explain one.

(2+3+5=10 Marks)

- $\mathbf{03}$) I) Write two seas are surrounded by the land completely.
 - II) What is Mountain ranges?
 - III) Write three climatic zones of the world and explain about one.

(2+3+5=10 Marks)

04) With the help of the world map is given and answer the questions 4, 5.



- I) Write the names of the countries are indicated by the letters of A, B. Which cultivate wheat in the world?
- II) Write three physical factors are needed for the wheat cultivation.
- III) Write three reasons for the importance of the wheat in the world market and explain about one.

(2+3+5=10 Marks)

- **05**) I) Write the names of the countries of dairy farming by the letters C, D.
 - II) Write three reasons for development of dairy farming.
 - III) a) Write three problems of dairy farming.
 - b) Write two modern trends of dairy farming.

(2+3+5=10 Marks)

- **06)** I) Write the place of minor crops research station in Sri Lanka.
 - II) Write three divisions of tea cultivation in Sri Lanka.
 - III) Write three reasons for the development of fishing industry in Sri Lanka and briefly explain about one.

(2+3+5=10 Marks)

- **07**) I) Write a country in Europe and a country in Asia which cultivated cotton.
 - II) Write three Regions for the importance in the iron and steel industry in China.
 - III) Write three problems of manufacturing industries of the world and briefly explain one.

(2+3+5=10 Marks)